APPENDIX E: PUBLIC INVOLVEMENT SUMMARY

- Public Notice/Advertisement
- EA Distribution
- Public Meeting
- Summary of Public Comments

E.1 Public Notice/Advertisement

A public notice/advertisement was published in the Mountrail County Promoter on February 14, 2024. This included a notice of the public meeting and a notice of availability for the EA. A description of the proposed project, along with information on how to access the EA and submit public comments, was included in the advertisement. The public comment period was open from February 14th through March 22, 2024. **Figure E-1** shows the affidavit and a copy of the publication.

Figure E-1: Affidavit and Copy of Public Notice/Advertisement

		AND
		NOTICE OF AVAILABILITY OF LENVIRONMENTAL ASSESSMENT.
1		FOR STANLEY MUNICIPAL AIRPORT TURF CROSSWIND
		RUNWAY PROJECT STANLEY, ND
		Notice is hereby given that the Stan- ley Municipal Airport Authority (SMAA)
		will hold an in-person public meeting on
		March 5th, 2024 to provide information and respond to questions and comments
		relative to the Environmental Assessment
		(EA) for the proposed Stanley Municipal Airport Turf Crosswind Runway project.
	VCC 1- 't CD FI'F'	Stanley City Hall in the Council Chamber
	Affidavit of Publication	The public meeting will be located at Stanley City Hall in the Council Chamber room at 221 S Main St, Stanley, ND 58784. The meeting will be held in an open house
	STATE OF NORTH DAKOTA) ss	format beginning at 6:30 p.m., with a brief informational presentation beginning at 7:00 p.m., including an opportunity for the public to ask questions. There is no set end
	County of Mountrail)	7:00 p.m., including an opportunity for the
	1. There of the being first duly sworn on my path.	time for the public meeting. The meeting will conclude once all who wish to leave
	l, being first duly sworn, on my oath, say that I am the bookkeeper of the Mountrail County Promoter, a weekly	written comments have had the opportu-
	newspaper of general circulation, published in the city of Stanley, in said county	nity to do so. The SMAA, as the Airport Sponsor,
	and state, and that the advertisement headed:	intends to undertake a project that includes constructing a new turf crosswind run-
		way at Stanley Municipal Airport to meet Federal Aviation Administration (FAA)
	101. 101. 40 4 10 10 10	airport design standards. The proposed
	Thetee of Tublic Meeting & awaitabity of EA	project includes on-site excavation to meet grading standards, land acquisition, storm
	0	pipe installation, modifications to existing electrical, the use of borrow sites, install-
	900 W	ing appropriate manyon hold notition sions
	a printed copy of which is here annexed, was published in the regular and	topsoil, seeding and mulching, and a stag- ing area and haul route for construction. In accordance with its responsibilities under the National Environmental Policy
	entire issue of said newspaper during the period and time of publication, and that the notice was published in the newspaper proper, and not in a	under the National Environmental Policy
	supplement,	Act (NEPA), the FFA requires the SMAA to complete an EA. The SMAA and its
		airport consultant evaluated the environ- mental impacts of proposed airfield im-
	for consecutive week to wit:	provements at Stanley Municipal Airport.
	Straight Matter Lines 93 February 14 . 20 24	During the EA process, the environmen- tal, economic, and social effects of the
		proposed development were considered. The results of the analysis are pub-
	First Time Line Rate, 20	lished in the EA document, which can be viewed on the project webpage, www.
	Subsequent Line Rate, 20	be viewed on the project webpage, www. meadhunt.com/StanleyEA. Alternatively, a hard copy of the EA document can be
		viewed at the following locations: Stan- ley City Hall at 221 S Main St, Stanley,
	Column Inches, 20	ND 58784; Stanley Public Library at 116
	First Time Inch Rate	S Main St, Stanley, ND 58784; and the North Dakota Aeronautics Commission
		at 2301 University Dr. Ste 22, Bismarck, ND 58504.
	Subsequent Inch Rates, 20	The purpose of the public meeting is
	Notary Fee Total Cost of Legal, \$ 79.98	The purpose of the public meeting is to address the proposed project's potential economic, social, and environmental effects, and the project's consistency with the affected areas' land use or planning strategy. All interested persons are invited to attend and to present concile.
	M //	the affected areas' land use or planning
	- Mary Ofele	strategy. All interested persons are invited to attend and to present concise, relevant
*	Subscribed and sworn to before me this 14 Thday of Teb.	oral or written statements concerning the economic, social, and environmental ef-
9	A.D. 20	fects of the development. Written comments will be accepted
	3 1 m 1 1	until 5:00 p.m. CDT on Friday, March
	Notary Public, State of North Dakota	22nd, 2024. Written comments can be submitted via email to jenna.weigman@
	KRIS M HALVORSON	meadhunt.com or mailed to: Stanley Municipal Airport EA Comments
	My Commission Expires Notary Public 20	c/o Jenna Weigman, Mead & Hunt 1702 Lawrence Drive
	State of North Dakota	De Pere, WI 54115 Before including your address, phone
	My commission expires Dec 28, 2025	number, e-mail address, or other personal
		identifying information in your comment, be advised that your entire comment - in-
		cluding your personal identifying infor- mation - may be made publicly available
		at any time. While you can ask us in your comment to withhold from public review
		your personal identifying information, we cannot guarantee that we will be able to
		do so. Feb. 14, 2024
		4 min 140 1/11/200

E.2 EA Distribution

E.2.1. Electronic Format

The EA was distributed electronically to appropriate federal, state, and local agencies, and other interested parties. The EA was sent to the following parties on February 14, 2024:

- North Dakota (ND) Game & Fish Department
- ND Department of Environmental Quality
- ND Department of Water Resources
- ND Parks & Recreation Department
- ND Department of Emergency Services
- ND Department of Health
- ND National Guard
- ND Geological Survey
- ND Soil Conservation Committee
- ND Public Service Commission
- ND Association of Counties
- United States Department of Agriculture (USDA)
- USDA Natural Resources Conservation Service
- US Army Corps of Engineers
- US Fish and Wildlife Service
- US Department of Energy

- US Environmental Protection Agency
- US Department of Housing & Urban Development
- Minot Air Force Base
- US Air Force Environmental Office
- Montana-Dakota Utilities Co. / WBI Energy
- Mountrail County Planning & Zoning
- Mountrail County Emergency Management
- Mountrail County Ag Agency/Weed Control
- Mountrail County Engineer
- Mountrail County Auditor
- City of Stanley Auditor / Deputy Auditor
- City of Stanley Assessor
- City of Stanley Planning & Zoning
- City of Stanley Public Works Director
- · City of Stanley Park Board

Figure E-2 shows an example letter that was sent to these parties along with the EA.

Figure E-2: Example Letter Sent with EA to Electronic Distribution List

February 14, 2024

Mr. Aaron Birst Executive Director, ND Association of Counties 1661 Capitol Way Bismarck, ND 58502

Subject: Notice of Public Meeting and Notice of Environmental Assessment (EA) for Stanley Municipal Airport

Dear Mr. Birst,

The Stanley Municipal Airport Authority (SMAA), with the Federal Aviation Administration (FAA) and the North Dakota State Aeronautics Commission (NDAC), is preparing an Environmental Assessment (EA) for a new turf crosswind runway at the Stanley Municipal Airport in Stanley, North Dakota.

To continue our coordination on this project, we are notifying you that the EA is available for review and public comment. The EA document can be viewed on the project webpage, www.meadhunt.com/StanleyEA. Alternatively, a hard copy of the EA document can be viewed at the following locations: Stanley City Hall at 221 S Main St, Stanley, ND 58784; Stanley Public Library at 116 S Main St, Stanley, ND 58784; and the North Dakota Aeronautics Commission at 2301 University Dr, Ste 22, Bismarck, ND 58504.

Notice is hereby given that the SMAA will hold an in-person public meeting on March 5th, 2024, to provide information and respond to questions and comments relative to the EA for the proposed Stanley Municipal Airport Turf Crosswind Runway project. The public meeting will be located at Stanley City Hall in the Council Chamber room at 221 S Main St, Stanley, ND 58784. The meeting will be held in an open house format beginning at 6:30 p.m., with a brief informational presentation beginning at 7:00 p.m., including an opportunity for the public to ask questions. There is no set end time for the public meeting. The meeting will conclude once all who wish to leave written comments have had the opportunity to do

The purpose of the public meeting is to address the proposed project's potential economic, social, and environmental effects, and the project's consistency with the affected areas' land use or planning strategy. All interested persons are invited to attend and to present concise, relevant oral or written statements concerning the economic, social, and environmental effects of the development.

Written comments will be accepted until 5:00 p.m. CDT on Friday, March 22nd, 2024. Written comments can be submitted via email to <u>jenna.weigman@meadhunt.com</u> or mailed to:

Stanley Municipal Airport EA Comments c/o Jenna Weigman, Mead & Hunt 1702 Lawrence Drive De Pere, WI 54115

Before including your address, phone number, e-mail address, or other personal identifying information in your comment, be advised that your entire comment – including your personal identifying information – may be made publicly available at any time. While you can ask us in your comment to withhold from public review your personal identifying information, we cannot guarantee that we will be able to do so.

Sincerely,

MEAD & HUNT, Inc.

E.2.2. Hard Copy Format

Hard copies of the EA were made available for public review and comment from February 14 through March 22, 2024. The document was available for viewing at the following locations:

- Stanley City Hall at 221 S Main St, Stanley, ND 58784
- Stanley Public Library at 116 S Main St, Stanley, ND 58784
- North Dakota Aeronautics Commission, 2301 University Dr, Ste 22, Bismarck, ND 58504

Figure E-3 shows the letter that was included with the hard copy EAs.

Figure E-3: Example Letter Sent with EA to Hard Copy Distribution List

NOTICE OF PUBLIC MEETING AND NOTICE OF AVAILABILITY OF ENVIRONMENTAL ASSESSMENT FOR STANLEY MUNICIPAL AIRPORT TURF CROSSWIND RUNWAY PROJECT STANLEY, ND

Enclosed is the Environmental Assessment (EA) for a proposed development at Stanley Municipal Airport. The EA should be made available for the public to view at Stanley City Hall. Please make this cover letter and the EA available to the public during all operating hours from February 14th until March 22nd, 2024.

The Stanley Municipal Airport Authority (SMAA), as the Airport Sponsor, intends to undertake a project that includes constructing a new turf crosswind runway at Stanley Municipal Airport to meet Federal Aviation Administration (FAA) airport design standards. The proposed project includes on-site excavation to meet grading standards, land acquisition, storm pipe installation, modifications to existing electrical, the use of borrow sites located on the west side of the Airport, installing crosswind runway hold position signs, topsoil, seeding and mulching, and a staging area and haul route for construction.

In accordance with its responsibilities under the National Environmental Policy Act (NEPA), the FAA requires the SMAA to complete an EA. The SMAA and its airport consultant evaluated the environmental impacts of proposed airfield improvements at Stanley Municipal Airport. During the EA process, the environmental, economic, and social effects of the proposed development were considered.

Notice is hereby given that the SMAA will hold an in-person public meeting on March 5th, 2024, to provide information and respond to questions and comments relative to the EA for the proposed Stanley Municipal Airport Turf Crosswind Runway project. The public meeting will be located at Stanley City Hall in the Council Chamber room at 221 S Main St, Stanley, ND 58784. The meeting will be held in an open house format beginning at 6:30 p.m., with a brief informational presentation beginning at 7:00 p.m., including an opportunity for the public to ask questions. There is no set end time for the public meeting. The meeting will conclude once all who wish to leave written comments have had the opportunity to do so.

The purpose of the public meeting is to address the proposed project's potential economic, social, and environmental effects, and the project's consistency with the affected areas' land use or planning strategy. All interested persons are invited to attend and to present concise, relevant oral or written statements concerning the economic, social, and environmental effects of the development.

Written comments will be accepted until 5:00 p.m. CDT on Friday, March 22nd, 2024. Written comments can be submitted via email to jenna.weigman@meadhunt.com or mailed to:

Stanley Municipal Airport EA Comments c/o Jenna Weigman, Mead & Hunt 1702 Lawrence Drive De Pere, WI 54115

Before including your address, phone number, e-mail address, or other personal identifying information in your comment, be advised that your entire comment – including your personal identifying information – may be made publicly available at any time. While you can ask us in your comment to withhold from public review your personal identifying information, we cannot guarantee that we will be able to do so.

E.2.3. Website

Mead & Hunt developed a project website where the EA and supplemental materials were made available to the public. Supplemental materials available on the website include the Aquatic Resources Delineation reports from 2020 and 2023, the Phase I Environmental Site Assessment from 2024, and the Class III Cultural Resource Inventory from 2023. The website provides a summary of the proposed project, information on the public comment period, and how to submit public comments. The website can be found at: www.meadhunt.com/StanleyEA.

E.3 Public Meeting

An in-person public meeting was held on March 5th, 2024, at the Stanley City Hall in the Council Chamber room at 221 S Main St, Stanley, ND 58784. The public meeting was held to provide information and respond to questions and comments about the EA for the proposed Stanley Municipal Airport Turf Crosswind Runway project. The meeting used an open house format beginning at 6:30 p.m., with a brief informational presentation hosted by Mead & Hunt staff members at 7:00 p.m. The public had an opportunity to ask question after the presentation. The meeting had 14 attendees, see **Figure E-4** for the sign-in sheet. **Figures E-5** shows the poster boards that were located around the Council Chamber room at the public meeting. **Figure E-6** shows a copy of the PowerPoint presentation slides.

Figure E-4: Public Meeting Sign-In Sheet



Participant sign-in sheet:

Name	Address	Phone or email
Thurcan Soreige	6354 85 d Ave AW	541-518-8287
David Enander	606/ 83-d Ave NW	701-628-2970
JeffRed.	9111 5755 NW Ross	629 - 2006
Gary Tande	7941 97 Hre NW POWERS L	Je 701 339 1239
Dalota Stammen	ROSS (ND 58776	629-0282
DAN Lindberg	7855 63rd St NW Stanley ND	629 2130
Ryan Hanna	Bertheld ND	290-1624
Steve Larsey	106 Grace Burlington	705-4386
SONFA	Palermo ND	701-628-1515
Ty Taybr	22 240 St SE	615-483-1911
Chal Hypel	Stanley 58784 403 5th ST SE Stanley	701-621-1580
Jon Lotus	- 411 15TSE Stanley	701-429-184
My John	8090 72 ad St NW, Stranky	701 240 9635
Deur Mortono	6205 80th Ave NW St	12 O

Figure E-5: Poster Boards for Public Meeting



All members of the public are welcome to attend!

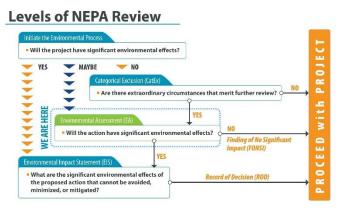
6:30 p.m.

Please join us to learn about the proposed turf crosswind runway development at 08D.









Stanley Ludicipal

PROJECT PURPOSE

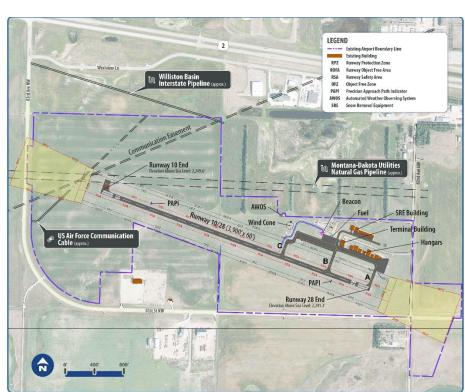
PROJECT NEED

- To provide adequate wind coverage for all aircraft regularly using 08D.
- To satisfy near-term user needs.
- To meet Federal Aviation Administration (FAA) airport design standards.
- Existing Runway 10/28 has 86.49% all-weather wind coverage for small aircraft.
 - FAA recommends 95% wind coverage for aircraft regularly using the airport.
- Stanley cannot provide 95% wind coverage without a new turf crosswind runway.

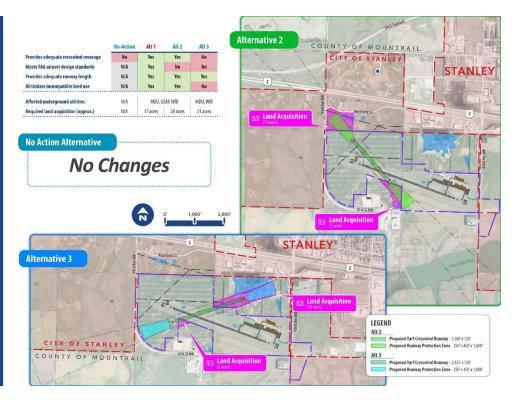












NEPA ENVIRONMENTAL RESOURCE CATEGORIES



C@2 Air Quality



Biological Resources



Farmlands



Hazardous Materials, Solid **Waste, Pollution Prevention**



Historic, Architectural, and Archaeological Resources



Land Use



Natural Resources and Energy Supply



Noise and Compatible Land Use



Socioeconomics



Visual Impacts



Water Resources

- Surface Water and Stormwater
- Wetlands



Share your feedback with us!

Written comments can be submitted via email to:

jenna.weigman@meadhunt.com

Written comments will be accepted until:

5:00 p.m. CT Friday, March 22nd, 2024



Figure E-6: PowerPoint Presentation Slides for Public Meeting

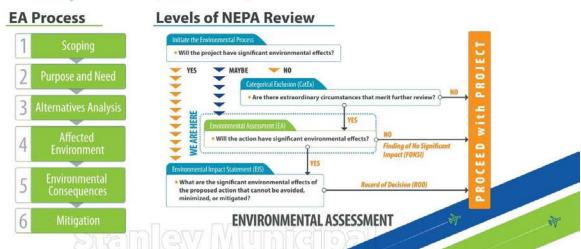
Turf Crosswind Runway 2/20 – Public Meeting

Evan Barrett, AICP, CM | March 5, 2024



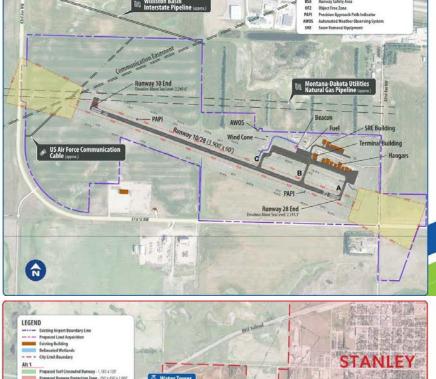


National Environmental Policy Act (NEPA)



Existing Airport Facilities

Proposed Action



LEGEND



Purpose

Mead &Hunt

- Provide adequate wind coverage for all aircraft regularly using 08D.
- Satisfy near-term user needs.
- Meet Federal Aviation Administration (FAA) airport design standards.

Need

- Existing Runway 10/28 has 86.49% all-weather wind coverage for small aircraft.
 - FAA recommends 95% coverage.
- Stanley cannot provide 95% wind coverage without a new turf crosswind runway.

ENVIRONMENTAL ASSESSMENT

种

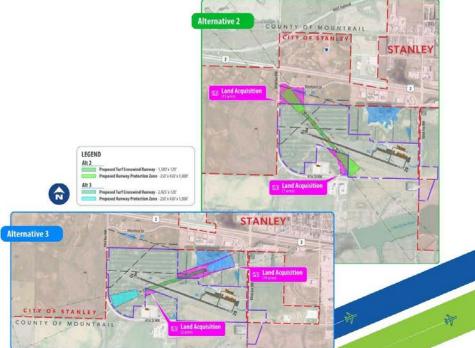
Alternatives Comparison

	No-Action	Alt 1	Alt 2	Alt 3
Provides adequate crosswind coverage	No	Yes	Yes	No
Meets FAA airport design standards	N/A	Yes	No	No
Provides adequate runway length	N/A	Yes	Yes	Yes
Minimizes incompatible land use	N/A	Yes	Yes	No
Affected underground utilities	N/A	MDU, U	AF, WBI	MDU, WBI
Required land acquisition (approx.)	N/A	17 acres	20 acres	21 acres
Mead &⊦lunt	ENVI	RONMENTA	L ASSESSME	ENT

LEGEND Color Sparre Control (Sparre Control of Long Control o

Other Alternatives Considered

Preferred Alternative



NEPA Resource Categories



Categories Analyzed in Detail

Hazardous Materials, Solid
Waste, Pollution Prevention

Historic, Architectural, and
Archaeological Resources

Land Use

Natural Resources and
Energy Supply

Socioeconomics

Water Resources

Surface Water and Stormwater



Next Steps

- → Written comments will be accepted until March 22
- → All written comments, and responses (if appropriate), will be incorporated into the Final EA document
- > The Federal Aviation Administration will issue a decision; one of two outcomes:
 - Finding of No Significant Impact (FONSI)
 - Prepare Environmental Impact Statement (EIS)



E.4 Summary of Public Comments

A total of six comments were received during the public comment period of February 14 through March 22, 2024. Four of these comments were submitted by individuals all in support of the proposed project. The remaining two comments were submitted by North Dakota agencies that expressed no concern with the proposed project (see **Figure E-7**).

Figure E-7: Public Comments

Turf Crosswind Runway 2/20 - Environmental Assessment	Mead
Public Information Meeting March 5, 2024	&Hun
Comment Form	
Name: C'had Hysjulien	
Address: Po Box 1042 Stanley ND 58784	
Comments:	
To whom it may concern	-
I would like to highly uncourage the appro	rust of
Brown wind runway at the Stanley air	out, This
proper will encuase the unability of Car	reset air
port. also will have a positive impact	on the
papety. With the addition it will also	help
seon owner ally of the Community of Stan	ly and
seanounceally of the Community of Stan	ith my
	ith my
questions.	ley and
	leg and with any
questions.	ley and with my
questions.	ley and
questions.	leg and with any
questions.	ley and
questions.	ley and
Surronding areas Ful fru to all us questions.	ley and
Thank you for your comments! Please hand in during the meeting or return to:	ley and
Thank you for your comments!	ley and
Thank you for your comments! Please hand in during the meeting or return to: Jenna Weigman	ley and



Comment Form

Name: MAN Lindberg
Address: Ska N/G NID
Comments:
Hopefully this CAN get Accomplished. There is certainly a need for it. Thankyou
There is certainly of need forit.
Thankyou
7

Thank you for your comments!

Please hand in during the meeting or return to:

Jenna Weigman Aviation Planner Mead & Hunt, Inc. 1702 Lawrence Drive De Pere, WI 54115



Comment Form

Name: Steve Larsen
Address: Burlington, ND
Comments:
the cross-wind runway will make this girport
much more useleful. With only one runway,
take off and landing is contingent on
Wind direction. Winds not alighned with
the run way could completely stop any activity
at Stanely
This addition will be so important and long-awaited
,
3+

Thank you for your comments!

Please hand in during the meeting or return to:

Jenna Weigman Aviation Planner Mead & Hunt, Inc. 1702 Lawrence Drive De Pere, WI 54115



Comment Form

Name:	Greg	Johnson	J	· .	M	
Address:		Stanley	ND			
Comments:		/ /	,, .			
7	his w	uch Nea	eded D	rojeit has	been on	the
	SAWING	Board	Los 50	Yyears. 5	bould hi	ave been
	love ,	long AgE	. New	Stud X-11	/	VAY
	will in	wase the	utility	of The	Parport An	L 15
	A low	impact	to the	Levico mus	et.	
	& W =	1				19
		100				
2		10	*	9.0		1
						<i>t</i>
	ă i	1				
	li li					

Thank you for your comments!

Please hand in during the meeting or return to:

Jenna Weigman Aviation Planner Mead & Hunt, Inc. 1702 Lawrence Drive De Pere, WI 54115



March 18, 2024

Jenna Weigman Mead and Hunt 1702 Lawrence Drive De Pere, WI 54115

Re: Stanley Municipal Airport EA

Dear Jenna,

The North Dakota Parks and Recreation Department (NDPRD) has reviewed the above-referenced proposed Stanley Municipal Airport Environmental Assessment in Stanley, North Dakota.

NDPRD's scope of authority and expertise covers properties that NDPRD owns, leases, or manages; properties protected under Section 6(f) of the Land and Water Conservation Fund (LWCF); rare plants; and ecological communities established through the Natural Heritage Program.

The project does not appear to affect properties NDPRD owns, leases, or manages.

The project does not appear to affect any properties protected under Section 6(f) of the LWCF.

A North Dakota Natural Heritage biological conservation database query determines if any current or historical plant or animal species of concern or other significant ecological communities are known to occur within an approximate one-mile radius of the project area. Based on this review, no known plant and animal species of concern or significant ecological communities are documented within or immediately adjacent to the project site.

We appreciate your commitment to rare plant, animal, and ecological community conservation, management, and inter-agency cooperation. For additional information, please contact Kathy Duttenhefner at 701-328-5370, 701-220-3377 (cell), or kgduttenhefner@nd.gov.

Thank you for the opportunity to comment on the proposed project.

Sincerely,

Kathy Duttenhefner

Kathy Duttenhefner, Chief Natural Resources Division

604 E Boulevard Ave Dept. 750 | Bismarck, ND 58505

PHONE: 701-328-5357 FAX: 701-328-5363 EMAIL: parkrec@nd.gov WEBSITE: www.parkrec.nd.gov



March 11, 2024

Jenna Weigman Mead and Hunt 1702 Lawrence Drive De Pere, WI 54115 Jenna.weigman@meadhunt.com

Dear Ms. Weigman

This is in response to your request for a review of the environmental impacts associated with the Stanley Municipal Airport project. .

The proposed project has been reviewed by Department of Water Resources (DWR), and the following comments are provided:

- Initial review indicates the project does not require a conditional or temporary permit for water appropriation. However, if surface water or groundwater will be diverted for construction of the project, a water permit will be required per North Dakota Century Code § 61-04-02. Please consult with the DWR Water Appropriation Division if you have any questions at (701) 328-2754 or appropinfo@nd.gov.
- There are no FEMA National Flood Insurance Program (NFIP) floodplains identified or mapped where the proposed project is to take place. No permit relative to the NFIP are likely required based on the current effective Flood Insurance Rate Map and State minimum standards. However, flood risk has been identified through the North Dakota Risk Assessment Mapservice and Base Level Engineering (BLE) (ndram.dwr.nd.gov). In the absence of FEMA NFIP data, BLE is often considered best available data and is recommended to be considered in the design process. The State of North Dakota has no formal NFIP permitting authority as all NFIP permitting decisions are considered by impacted NFIP participating communities, the community with zoning authority for the area in question. Please work directly with the local floodplain administrators of the zoning authorities impacted.

Thank you for the opportunity to provide review comments. Should you have further questions, please contact me at 701-328-4970 or vdavila@nd.gov.

Sincerely,

Vanessa Davila

Water Resource Planner

VD:dm/1570

1200 Memorial Hwy | Bismarck, ND 58504 | 701.328.2750 | DWR.nd.gov